Water vapour in the Central Arctic: How well do Satellite Products, Reanalyses and Reference Observations from MOSAiC agree?



MOSAIC

C41C-1527

Andreas Walbröl¹, Janna E. Rückert², Gunnar Spreen², Susanne Crewell¹, Kerstin Ebell¹

¹Institute for Geophysics and Meteorology, University of Cologne, Cologne, Germany, ²Institute of Environmental Physics, University of Bremen, Bremen, Germany

I: Motivation

- Water vapour is the strongest greenhouse gas and results in a positive climate feedback loop: Water vapour feedback^[1-2]
- Observations indicate moistening of Arctic for certain regions and seasons, but uncertainties among reanalyses and satellite products are large^[3-5]
- Vertical water vapour distribution affects downward thermal-infrared radiation^[6]
- > We need high-quality water vapour observations from field campaigns with high spatial and temporal resolution
- **➤** How well do satellite products and reanalyses agree with reference observations from MOSAiC?
- > How well are Arctic humidity profiles represented by reanalyses and satellite products?

II: Reference observations from MOSAiC:

- Vaisala RS41 radiosondes: Temperature & humidity profiles, Integrated Water Vapour (IWV)
- Microwave radiometers (MWRs) HATPRO and MiRAC-P (Fig. 1): Measure radiances emitted from atmospheric gases and hydrometeors (see PAMTRA^[7] simulations in Fig. 2)
 - Supervised machine learning (Neural Network) algorithm combining both MWRs for improved temperature and humidity profiling, and IWV estimates compared to single-instrument retrievals^[8]




Fig. 1: Microwave radiometers HATPRO (left) and MiRAC-P (right).

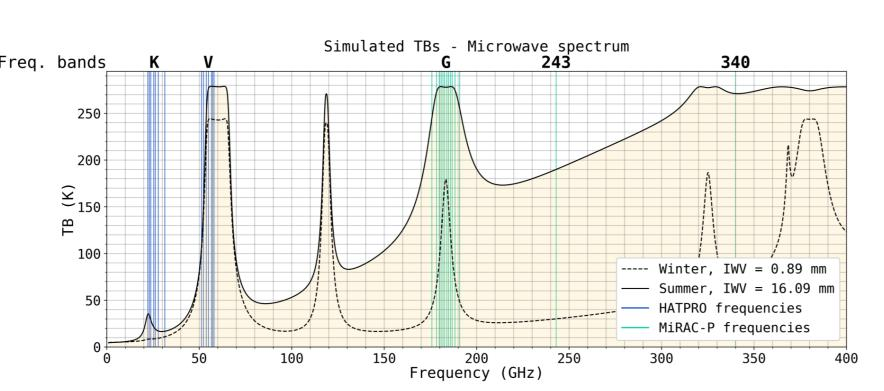


Fig. 2: Simulated radiances for low and high IWV conditions. Vertical lines indicate the measurement frequencies of HATPRO and MiRAC-P.

III: Water vapour error reduction: Synergy vs single radiometer

We evaluate single-instrument and synergetic retrievals with MOSAiC radiosondes for IWV (Fig. 3) and specific humidity profiles (Fig. 4).

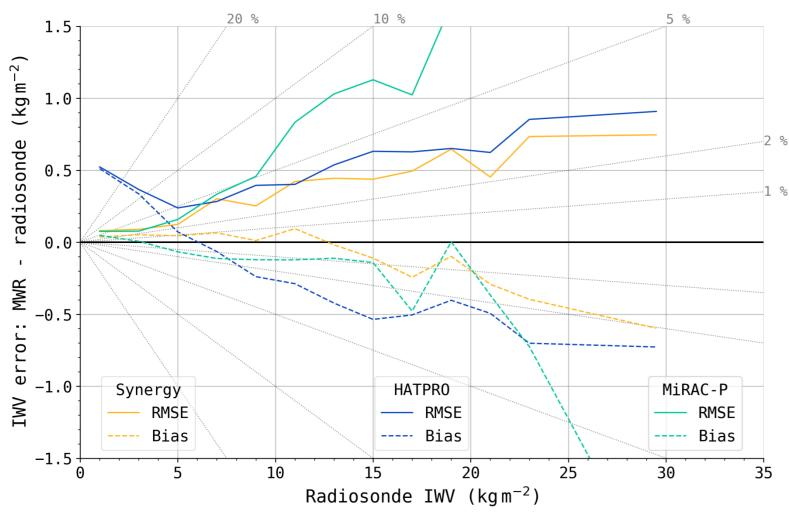
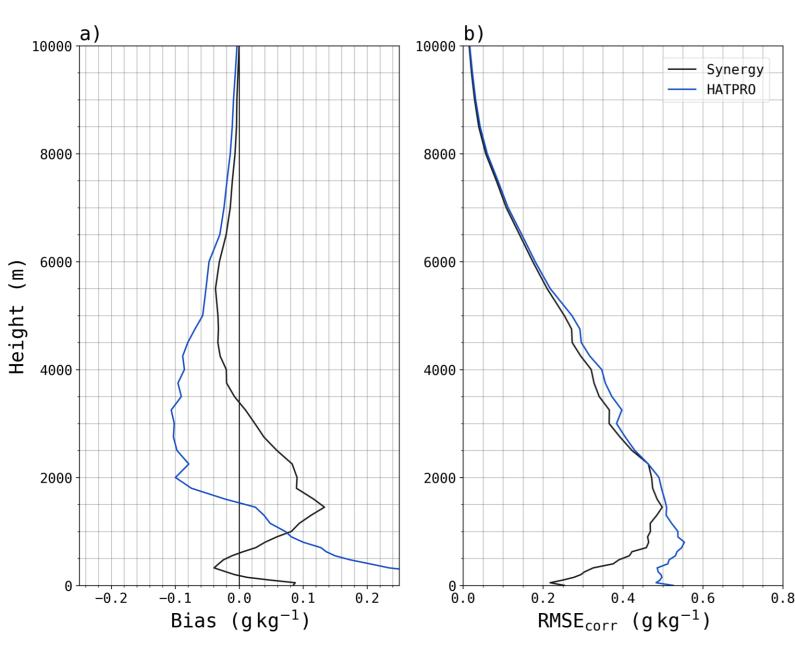


Fig. 3: IWV root mean squared error (RMSE) and bias with respect to MOSAiC radiosondes for single-instrument and synergetic retrievals.



The vertical information content (Degrees Of Freedom (DOF)) of retrieved specific humidity profiles with different frequency combinations has been estimated with ERA5 data and simulated radiances (Fig. 5).

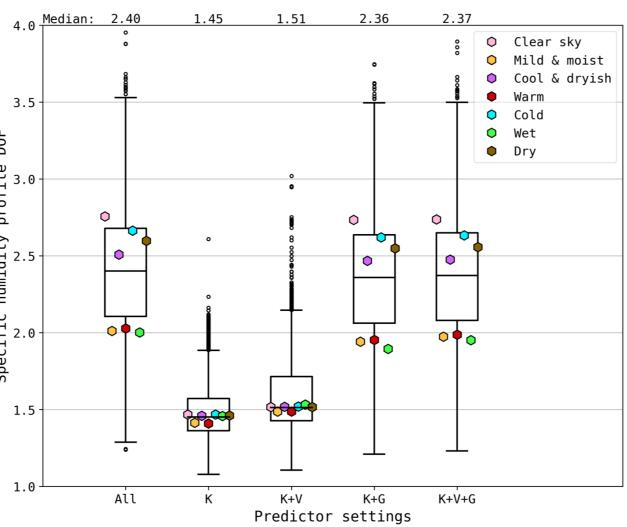


Fig. 5: Boxplot showing the DOF for various frequency combinations and atmospheric conditions in the Neural Network retrieval.

Compared to single-instrument:

- Error reduction by a factor of 2 close to the surface
- Almost doubled DOF

← Fig. 4: Specific humidity error profiles showing 🖟 the bias (a) and bias-corrected-RMSE (b) with respect to MOSAiC radiosondes.

REFERENCES & ACKNOWLEDGEMENTS

- [1] Wendisch, M. et al. 2023. BAMS 104, E208–E242, doi: 10.1175/BAMS-D-21-0218.1 [2] Ghatak, D. & J. Miller 2013. JGR: Atmospheres 118, no. 14, 7569-7578, doi:
- 10.1002/jgrd.50578 [3] Rinke, A. et al., 2019. J. Clim. 32, 6096-6116, doi: 10.1175/JCLI-D-19-0092.1
- [4] Crewell, S. et al., 2021. Atmos. Meas. Tech. 14, no. 7, 4829–4856, doi: 10.5194/amt-
- [5] Parracho, A. C. et al., 2018. ACP 18, 16213-16237, doi: 10.5194/acp-18-16213-2018
- [6] Tjernström, M. et al. 2019. J. Clim. 32, no. 3, 769-789, doi: 10.1175/JCLI-D-18-0216.1 [7] Mech et al. 2020. Geosci. Model Dev. 13, 4229-4251, doi: 10.5194/gmd-13-4229-2020
- [8] Walbröl, A. et al., 2022. Sci. Data 9, no. 534, doi: 10.1038/s41597-022-01504-1 [9] Rückert, J. E. et al. 2023. Earth and Space Science 10, e2023EA003177, doi:
- 10.1029/2023EA003177

We gratefully acknowledge the funding by the Deutsche Forschungsgemeinschaft (DFG, German Research Foundation) for the ArctiC Amplification: Climate Relevant Atmospheric and SurfaCe Processes, and Feedback Mechanisms (AC)3 Project Number 268020496 – TRR 172 within the Transregional Collaborative Research Center. and Hersbach et al. (2018b) were downloaded from the Copernicus Climate Change Service (C3S) Climate Data Store. The microwave radiometer HATPRO was funded by Federal Ministry of Education and Research (BMBF) under FKZ: 01LKL1603A.

IVa: Integrated water vapour comparison

- Reanalyses: ERA5, MERRA2
- Satellite products: IASI Combined Sounding Products Metop, AMSR-E/2 IWV retrieval^[9] With the IWV from the synergetic retrieval as reference, errors of each dataset are computed.

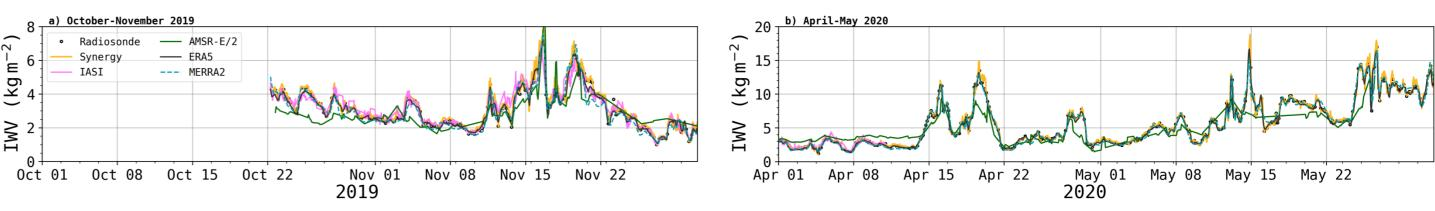


Fig. 6: IWV time series for parts of MOSAiC from radiosondes, MWR, reanalyses and satellite products.

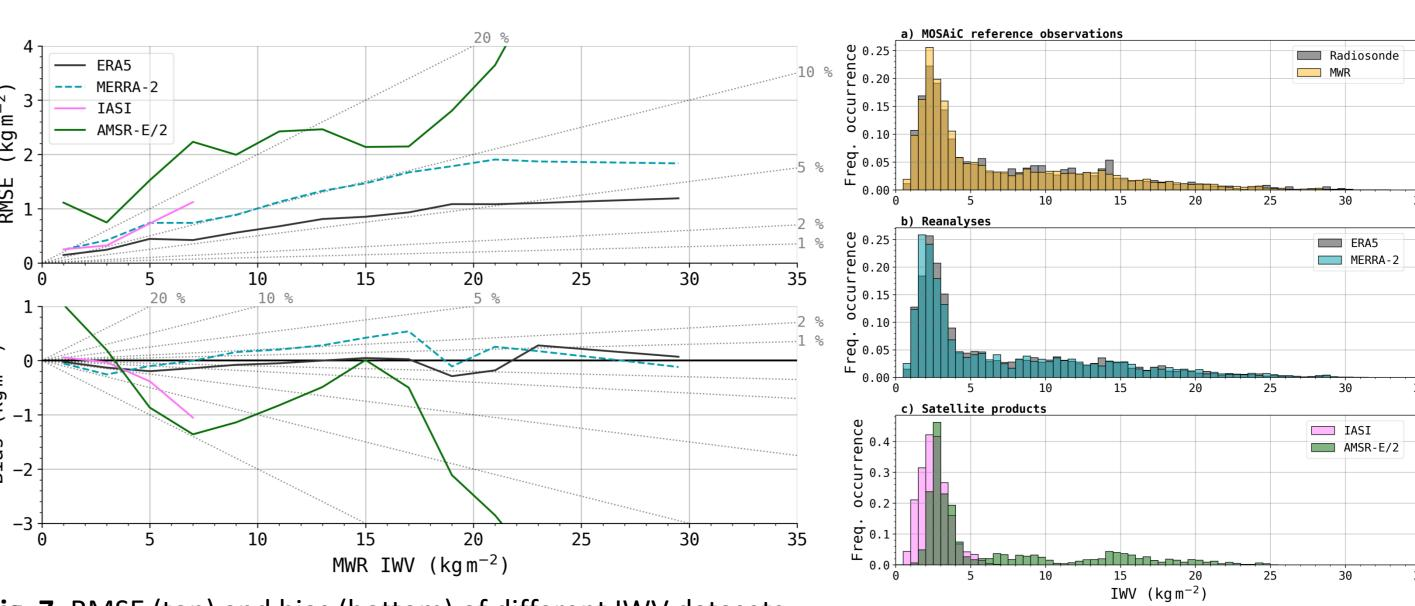


Fig. 7: RMSE (top) and bias (bottom) of different IWV datasets from reanalyses and satellites.

Fig. 8: IWV histograms from MOSAiC reference observations (a), reanalyses (b) and satellite products (c).

— Radiosonde

--- MERRA-2 model levels --- ERA5 model levels

- Apart from slight biases (5 %), ERA5 agrees very well with MOSAiC observations for IWV and humidity profiles (but radiosondes have been assimilated)
- MERRA2 shows negative biases for low IWV, positive bias for high IWV
- The satellite products IASI & AMSR-E/2 have biases > 10 % in low IWV conditions

IVb: Humidity profile comparison

Case study of a developing humidity inversion on 20 November 2019. Here, the AMSR-E/2 is excluded because it contains IWV only (Fig. 9 and 10). ERA5 captures the inversion best compared to the reference observations. 1: Radiosonde 2019-11-20T05:05

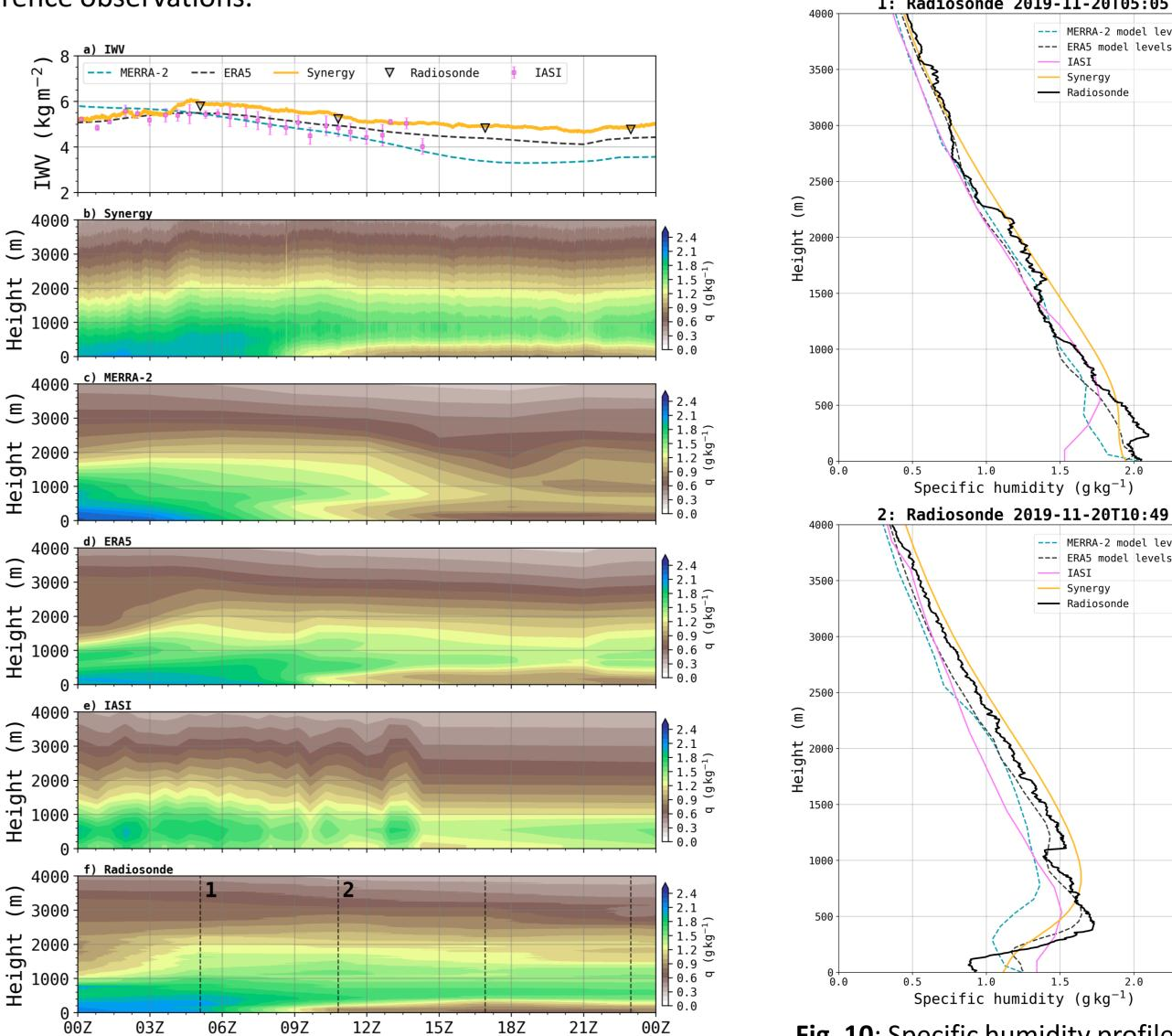


Fig. 9: (a) IWV and (b) – (f) specific humidity time-height cross sections from reanalyses, satellite products and MOSAiC reference observations.

Time of 2019-11-20 in HHZ

Fig. 10: Specific humidity profile snapshots at 05:05 (top) and 10:49 UTC (bottom) on 2019-11-20.

- The synergetic MWR humidity profile retrieval is able to resolve the inversion and capture its development
- ERA5 agrees well with radiosonde observations, which is expected because they have been assimilated
- IASI and MERRA2 cannot capture the strength and development of the humidity inversion

V: OUTLOOK

- Perform statistical analysis of humidity inversion characteristics
- Investigate influence of humidity profile errors on downward thermal-infrared radiation errors

TRANSREGIONAL COLLABORATIVE RESEARCH CENTRE





COORDINATING UNIVERSITY







