Transregional Collaborative Research Centre TR 172

ArctiC Amplification: Climate Relevant Atmospheric and SurfaCe Processes, and Feedback Mechanisms $(AC)^3$

ACLOUD

May 22 - June 28, 2017

Longyearbyen, Spitzbergen



+ KIT + MPI + LaMP + Uni Mainz









Table of Contents



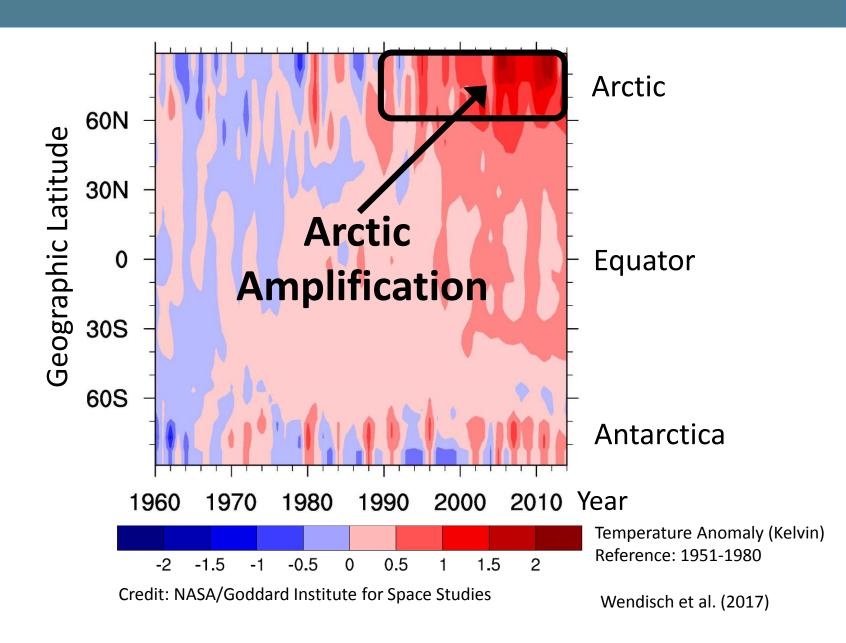
- 1. Why are we here?
- 2. What do we want to do?
- 3. How do we organize ourselves?



Clouds over the Beaufort-Sea, Northern Territories. **RACEPAC 2014** campaign with Polar 5 & 6.



1. Why are we here?

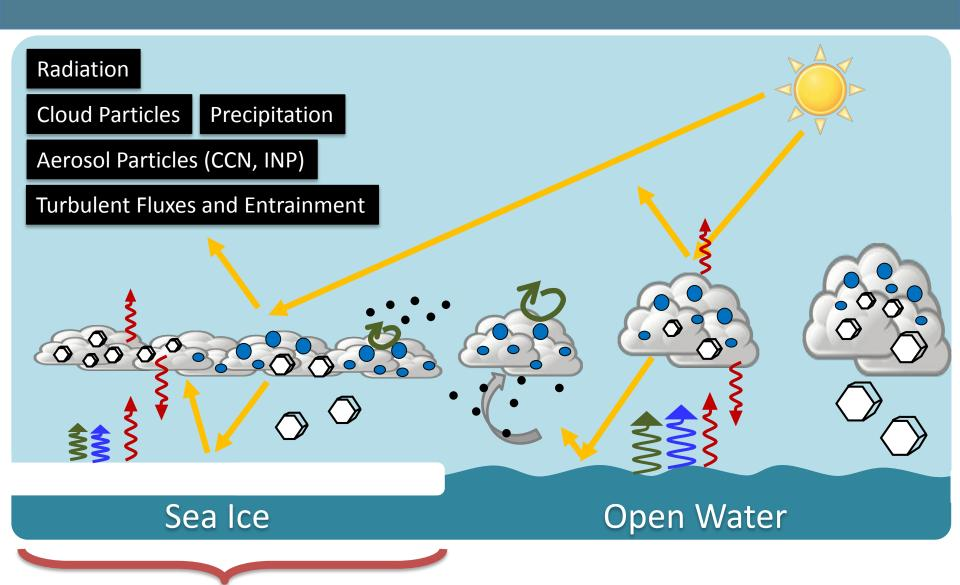


1. Why are we here?

Wendisch et al. (2017)

2. What do we want to do?

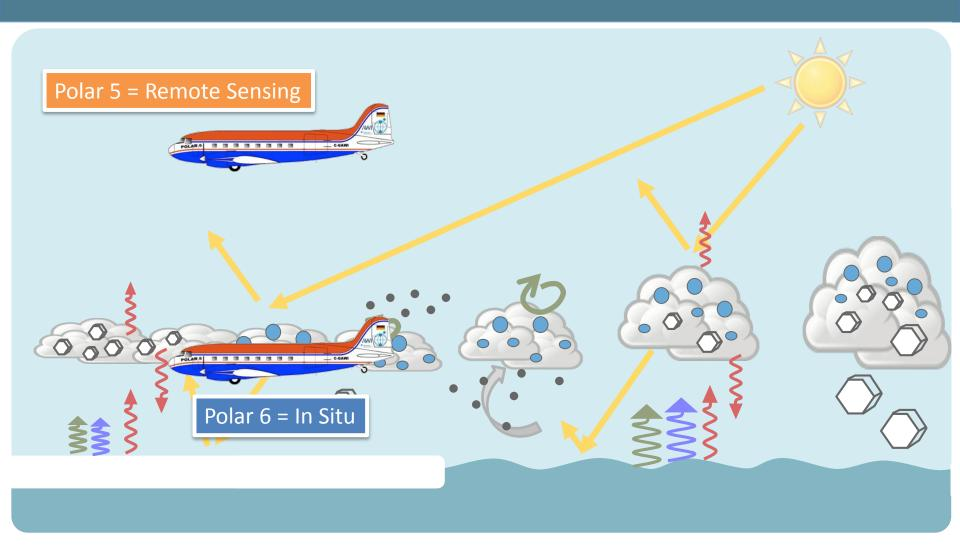




Focus on clouds above sea ice

2. What do we want to do?





Collocated Measurements

2. What do we want to do?

✓ 24/5, 12:00 Polarstern (PS) leaves Bremerhaven

✓ 31/5, 8:00-12:00 PS in LYR

✓ 21/6-23/6 PS in LYR



3. How do we organize ourselves?

A mission includes ...

Prep day

Flight day

Postflight day

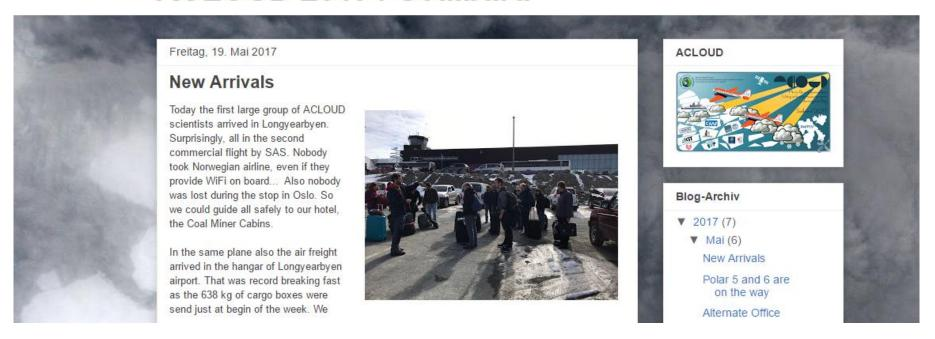
- 13:00 Met
- Then PI meeting (maybe not all)
- of plans with all

- 08:00 Met
 - → Go/NoGo
- Flight
- 18:00 Discussion 18:00 De-briefing meeting

Flight report

ACLOUD

ACLOUD 2017 / Svalbard



ACLOUD Blog:

https://acloud2017.blogspot.com/

(AC)^3:

http://ac3-tr.de/

Weather briefing

ACLOUD Longyearbyen, Svalbard

Sun 04 June 2017 – **Mon 05 June** – Thu 8 June 2017

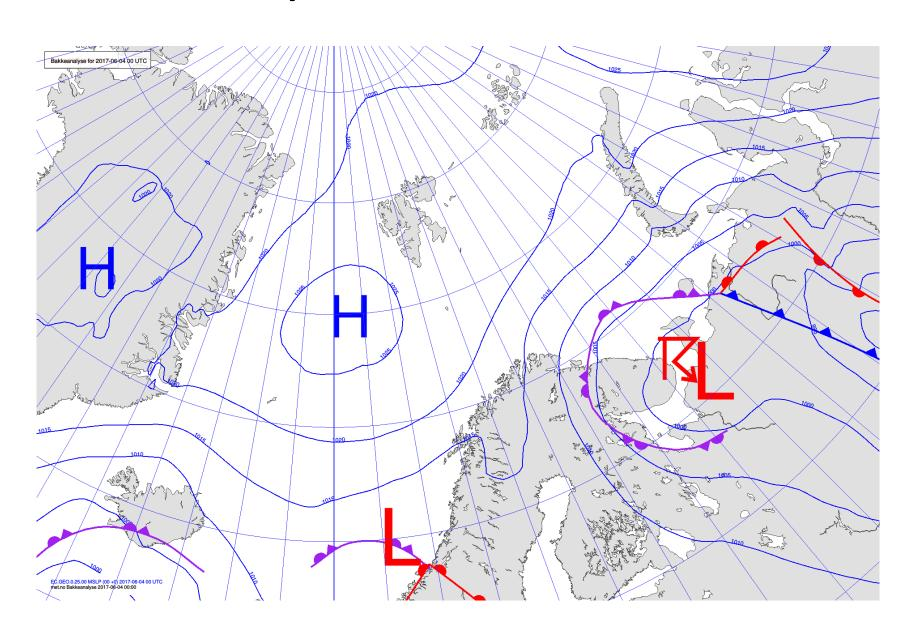
Summary

The high pressure system has shifted north to the direct west of Spitsbergen and brings us northerly winds over the open water west. In the fjord wind speeds are low and vary from west to southwest. Low clouds can be found near the coast, stretching north. Some cirrus above.

Tomorrow low clouds can still be found north of Spitsbergen, while clouds in all levels come closer from the south, transported by a low.

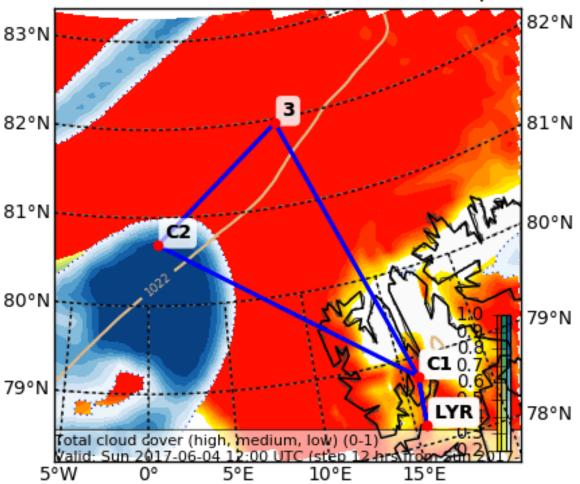
The front will reach us approximately Tuesday morning. Position of Polarstern (semi stationary) 81.95° N, 10.46° E

Analysis 04 June 2017 @ 12 UTC

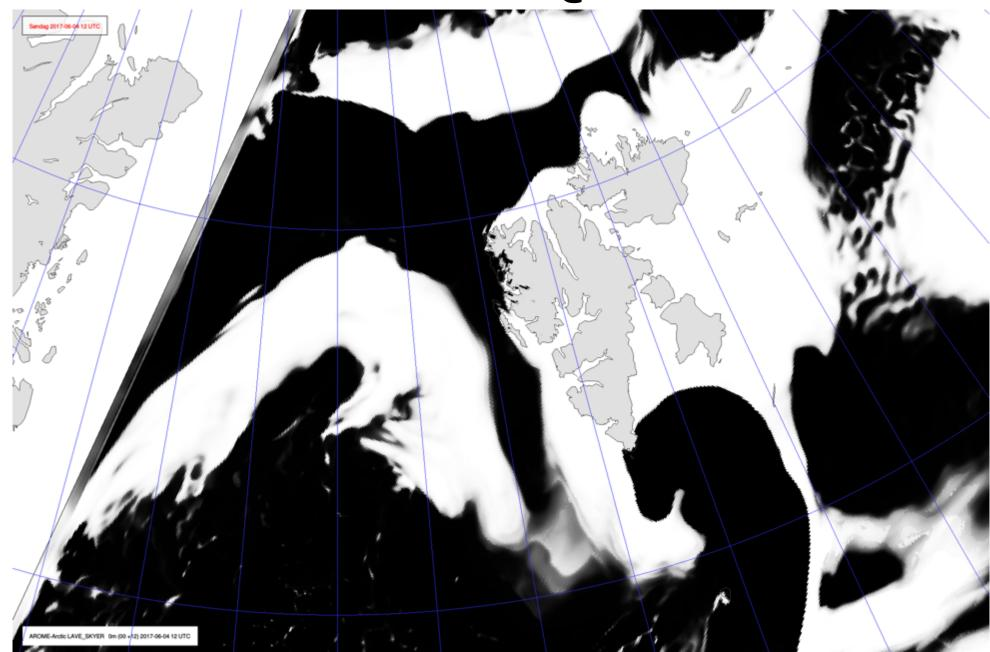


Clouds Today 12 UTC

Cloud Cover (0-1) (Total Cloud Cover)
Valid: Sun 2017-06-04 12:00 UTC (step 12 hrs from Sun 2017-06-04 00:00 UTC)

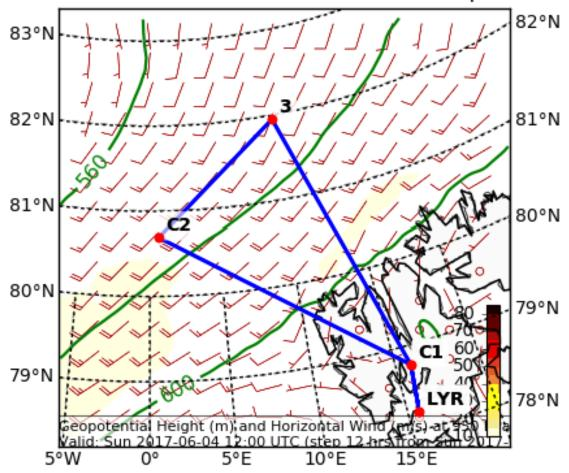


Cloud 04 June 2017 @ 12 UTC

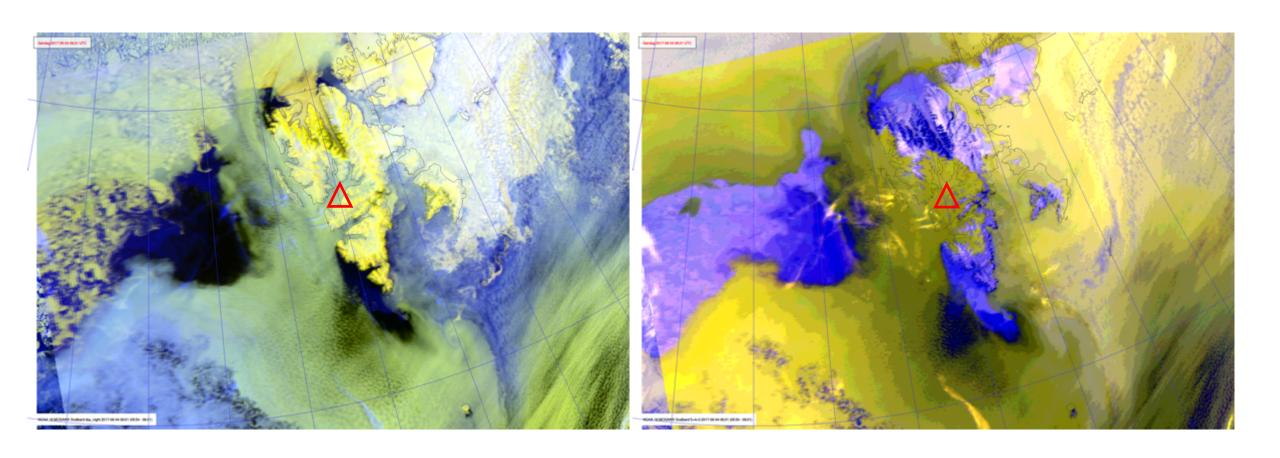


Wind Today 12 UTC

Geopotential Height (m) and Horizontal Wind (m/s) (Wind Speed 10-85 m/s) at 9! Valid: Sun 2017-06-04 12:00 UTC (step 12 hrs from Sun 2017-06-04 00:00 UTC)

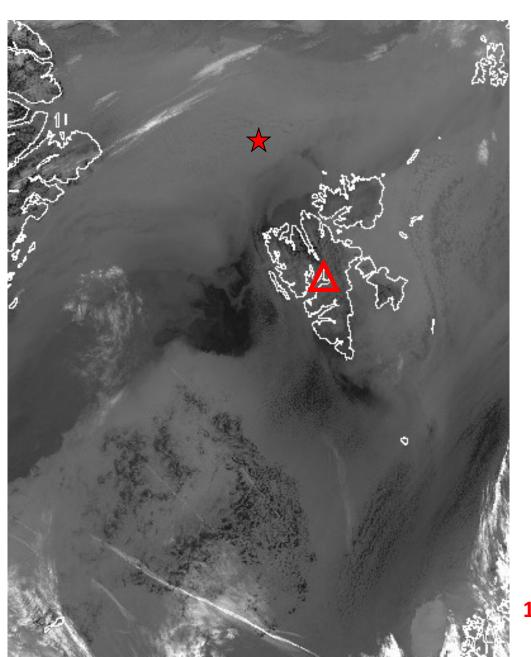


NOAA-19 04 June 2017 @ 0601 UTC



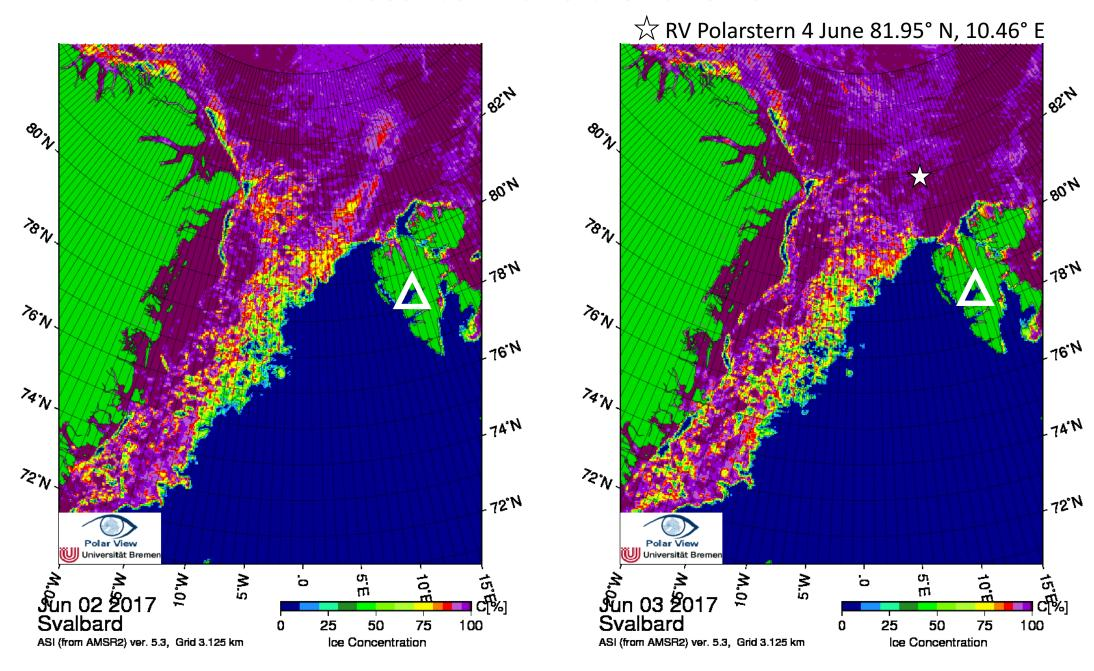
10.8 μm IR, Ch 5+4+3

NOAA-19 04 June 2017 @ 0751 UTC



RV Polarstern (81.95° N, 10.46° E)

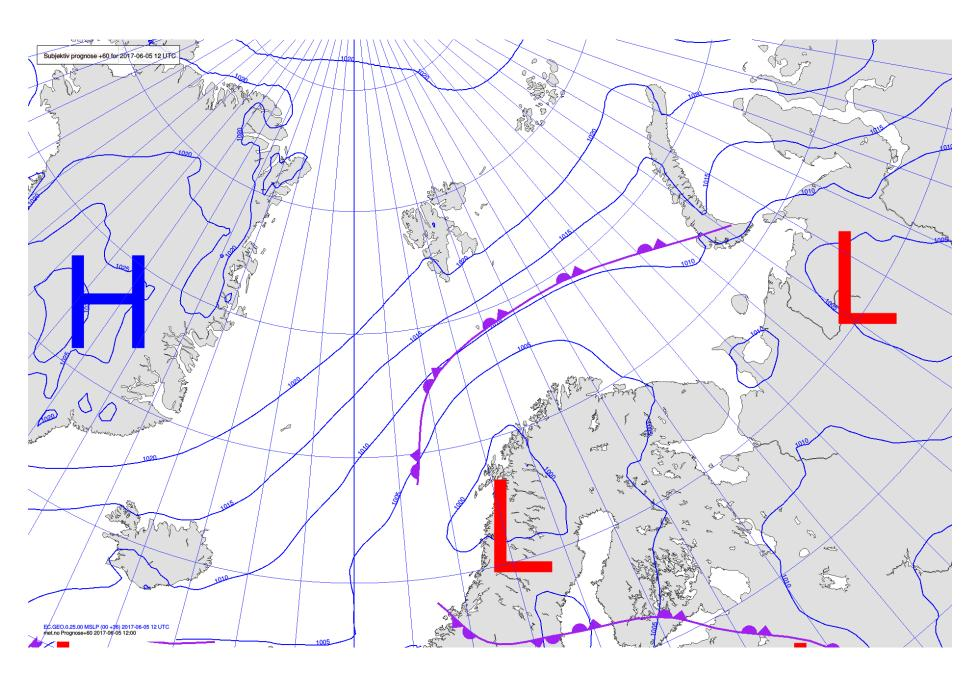
Arctic sea ice 2 June & 3 June 2017



Flight Day

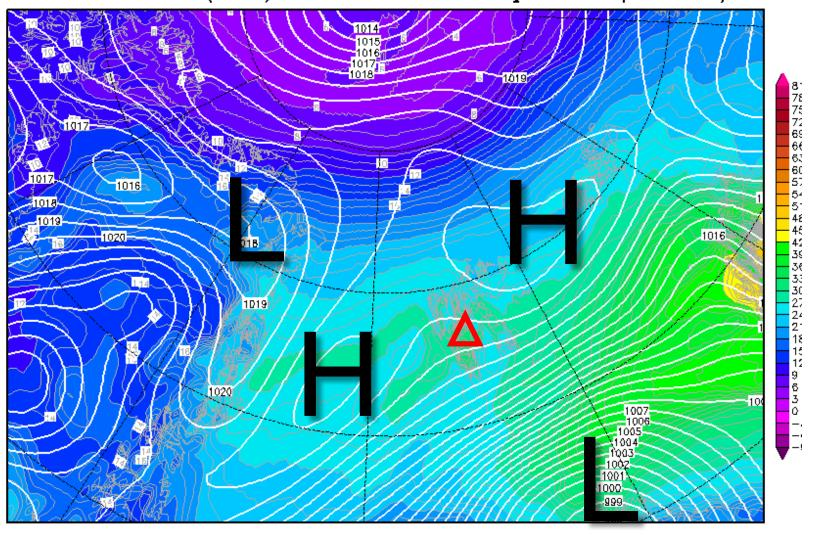
Sun 04 June 2017

General Situation Mon 05 June 2017 – 12 UTC

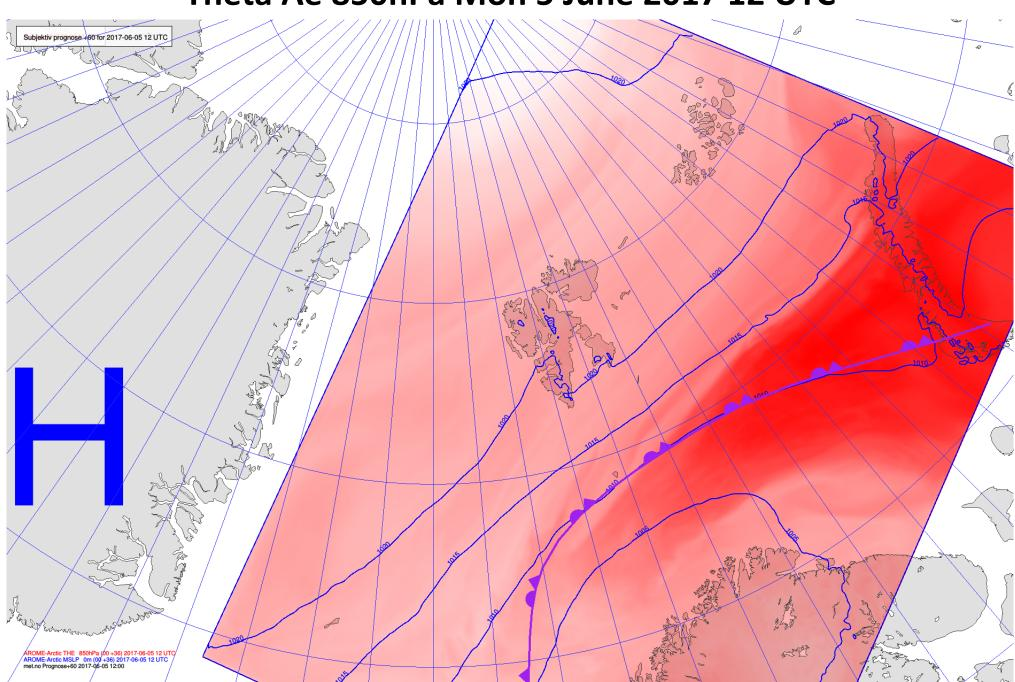


850-hPa Theta Equiv. 05 June 2017 @ 12 UTC

Init: Sun,04JUN2017 00Z Valid: Mon,05JUN2017 12Z Bodendruck (hPa) und 850 hPa Aeq.Pot.T. (Grad C)

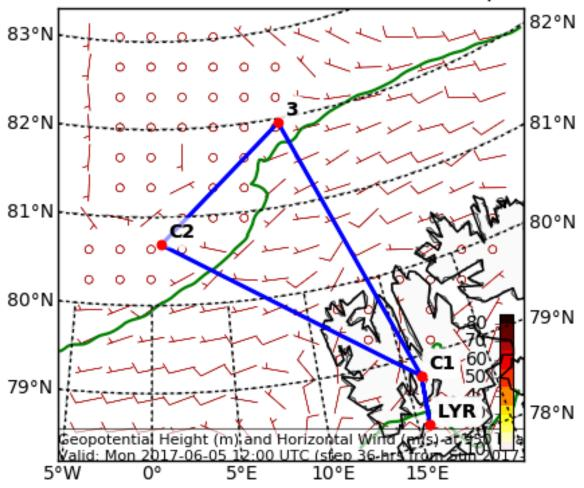


Theta Ae 850hPa Mon 5 June 2017 12 UTC



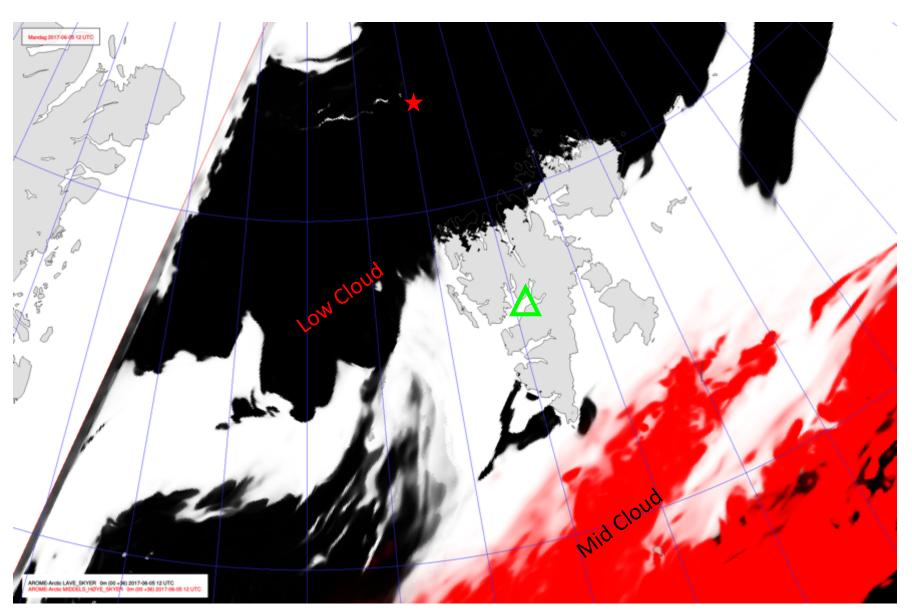
Wind Tomorrow 12 UTC

Geopotential Height (m) and Horizontal Wind (m/s) (Wind Speed 10-85 m/s) Valid: Mon 2017-06-05 12:00 UTC (step 36 hrs from Sun 2017-06-04 00:00



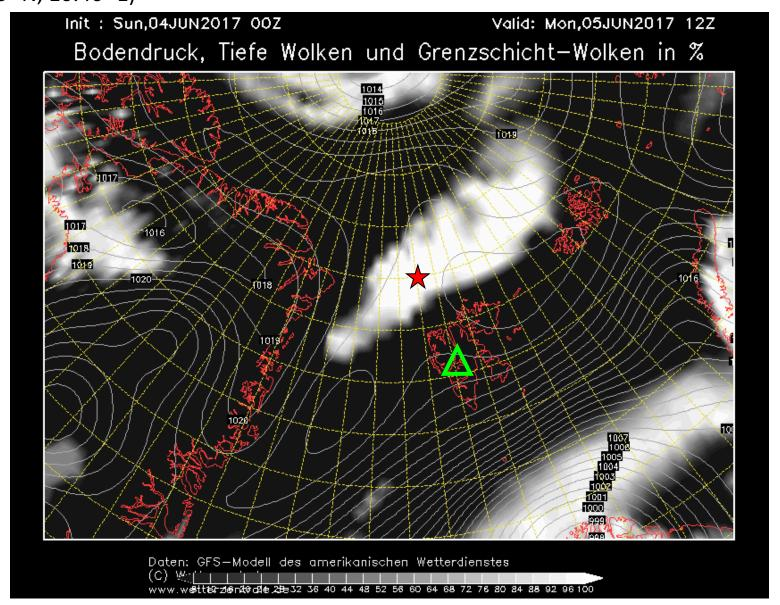
Low-level cloud cover 05 June 2017 @ 12 UTC

★ RV Polarstern (81.95° N, 10.46° E)



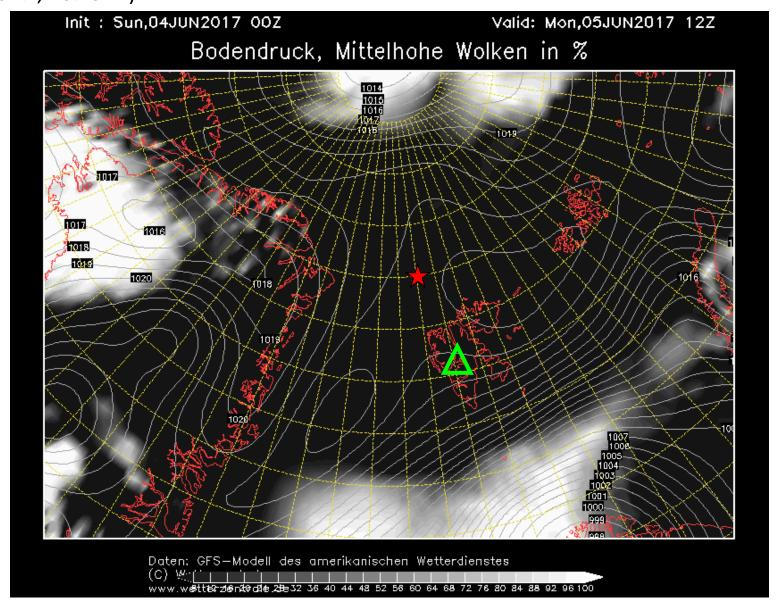
Low-level cloud cover 05 June 2017 @ 12 UTC

RV Polarstern (81.95° N, 10.46° E)



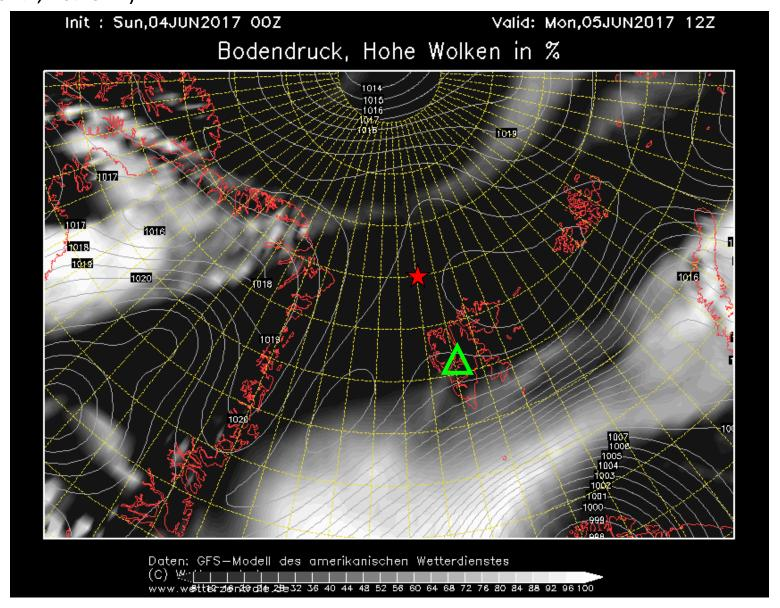
Mid-level cloud cover 05 June 2017 @ 12 UTC

★ RV Polarstern (81.96° N, 10.19° E)



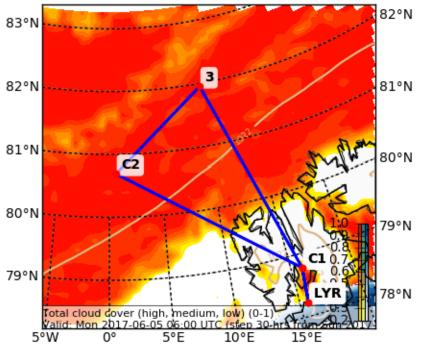
High-level cloud cover 05 June 2017 @ 12 UTC

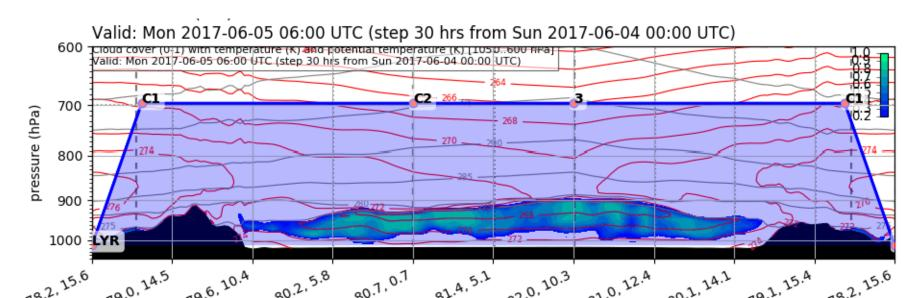
★ RV Polarstern (81.96° N, 10.19° E)



Forecast Tomorrow 06 UTC

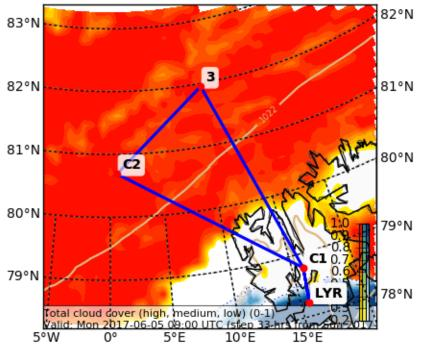
Cloud Cover (0-1) (Total Cloud Cover)
Valid: Mon 2017-06-05 06:00 UTC (step 30 hrs from Sun 2017-06-04 00:00 UTC)

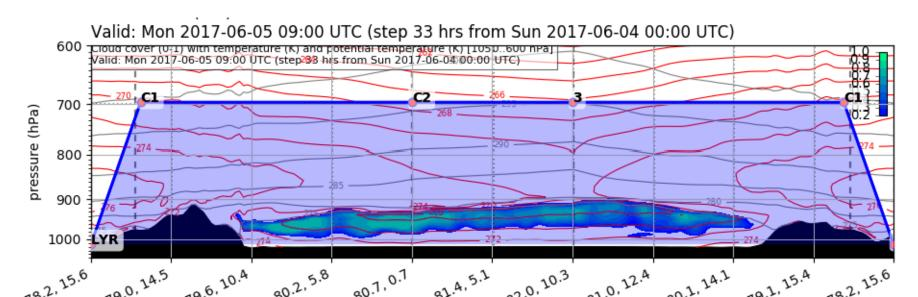




Forecast Tomorrow 09 UTC

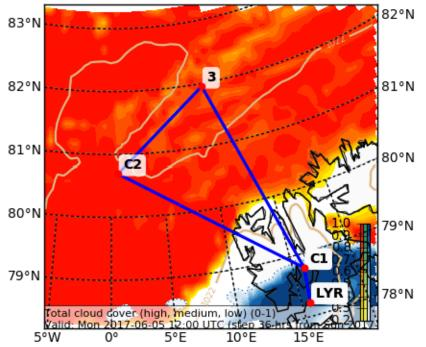
Cloud Cover (0-1) (Total Cloud Cover)
Valid: Mon 2017-06-05 09:00 UTC (step 33 hrs from Sun 2017-06-04 00:00 UTC)

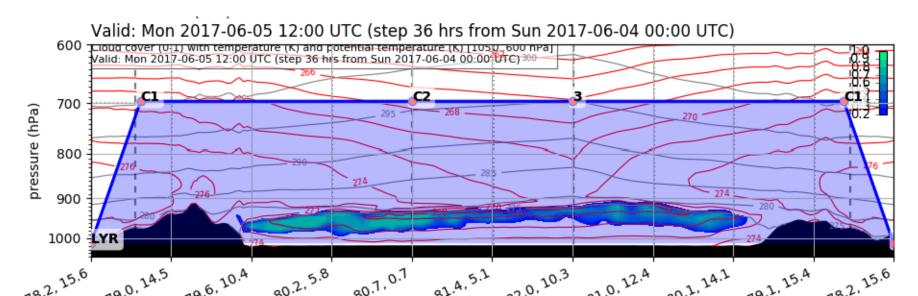




Forecast Tomorrow 12 UTC

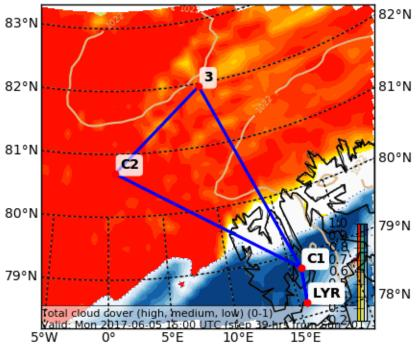
Cloud Cover (0-1) (Total Cloud Cover)
Valid: Mon 2017-06-05 12:00 UTC (step 36 hrs from Sun 2017-06-04 00:00 UTC)

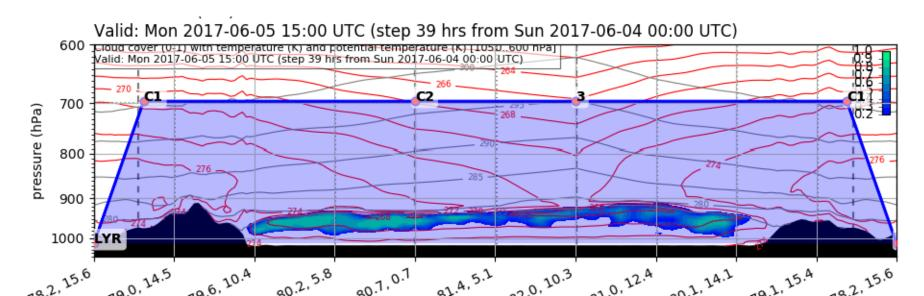




Forecast Tomorrow 15 UTC

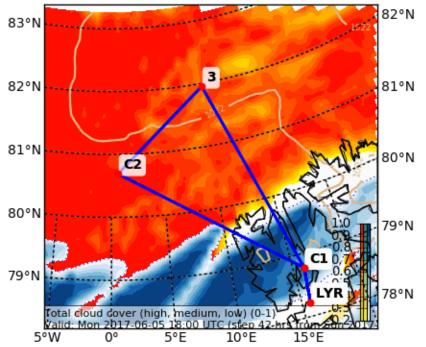
Cloud Cover (0-1) (Total Cloud Cover)
Valid: Mon 2017-06-05 15:00 UTC (step 39 hrs from Sun 2017-06-04 00:00 UTC)

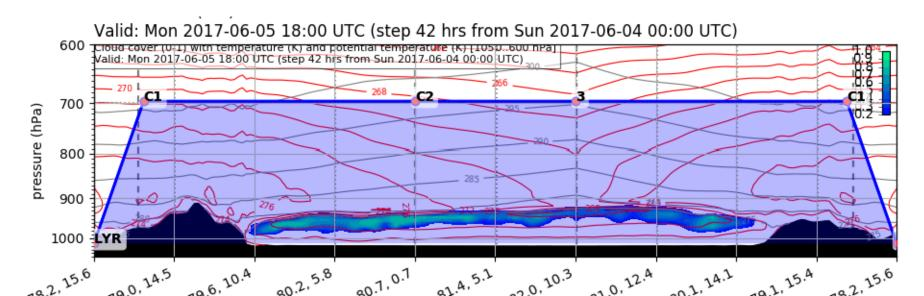




Forecast Tomorrow 18 UTC

Cloud Cover (0-1) (Total Cloud Cover)
Valid: Mon 2017-06-05 18:00 UTC (step 42 hrs from Sun 2017-06-04 00:00 UTC)

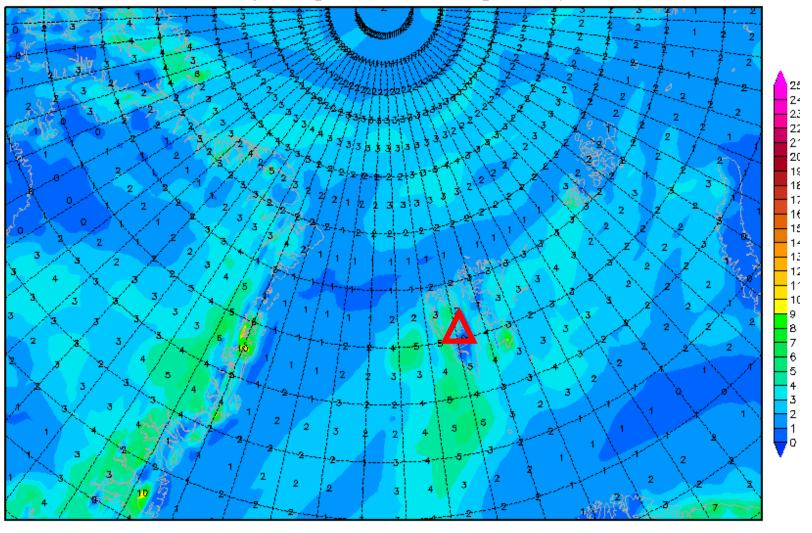




2-m dew point diff. 5 June 2017 @ 12 UTC

Init: Sun,04JUN2017 00Z Valid: Mon,05JUN2017 12Z

2m (Temperatur-Taupunkt)

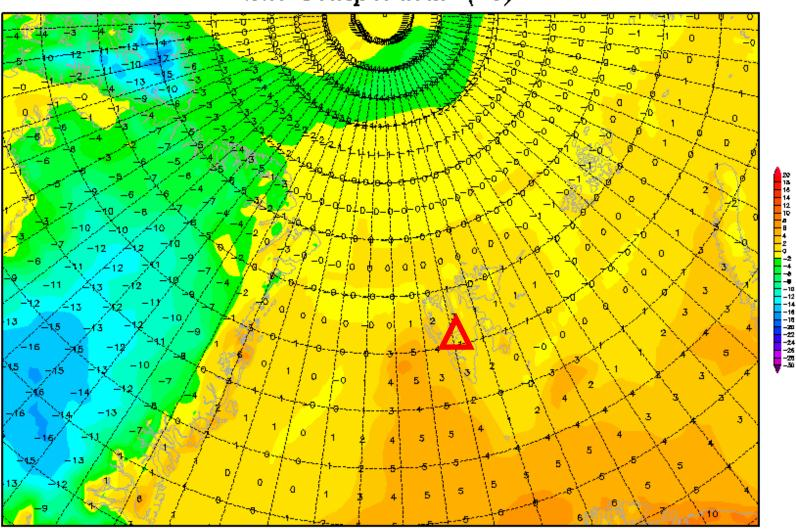


Daten: GFS
(C) Wetterzentrale

2-m temperature 5 June 2017 @ 12 UTC

Init: Sun,04JUN2017 00Z Valid: Mon,05JUN2017 12Z

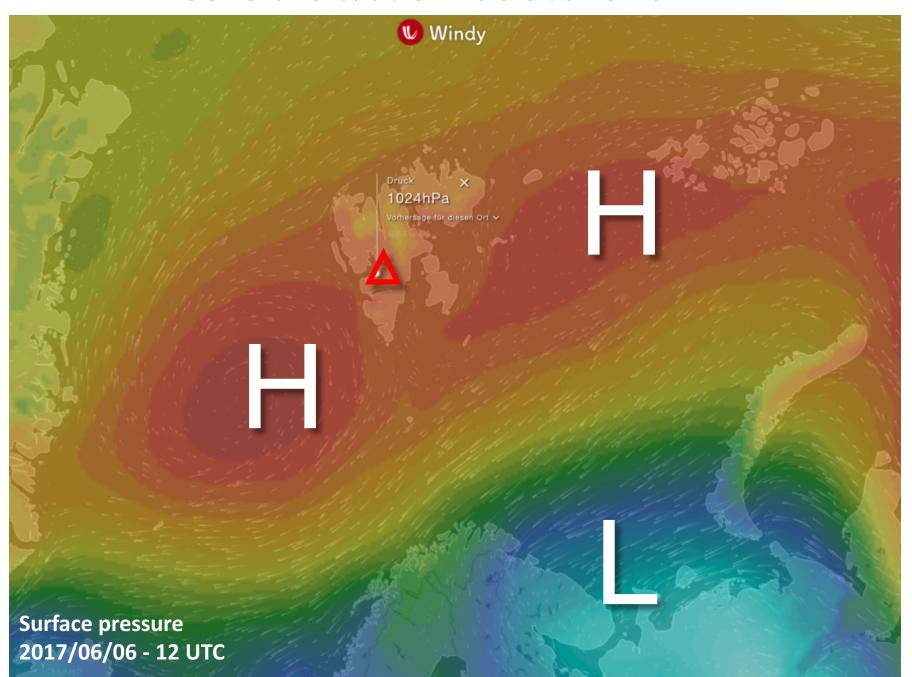
2m Temperatur (°C)

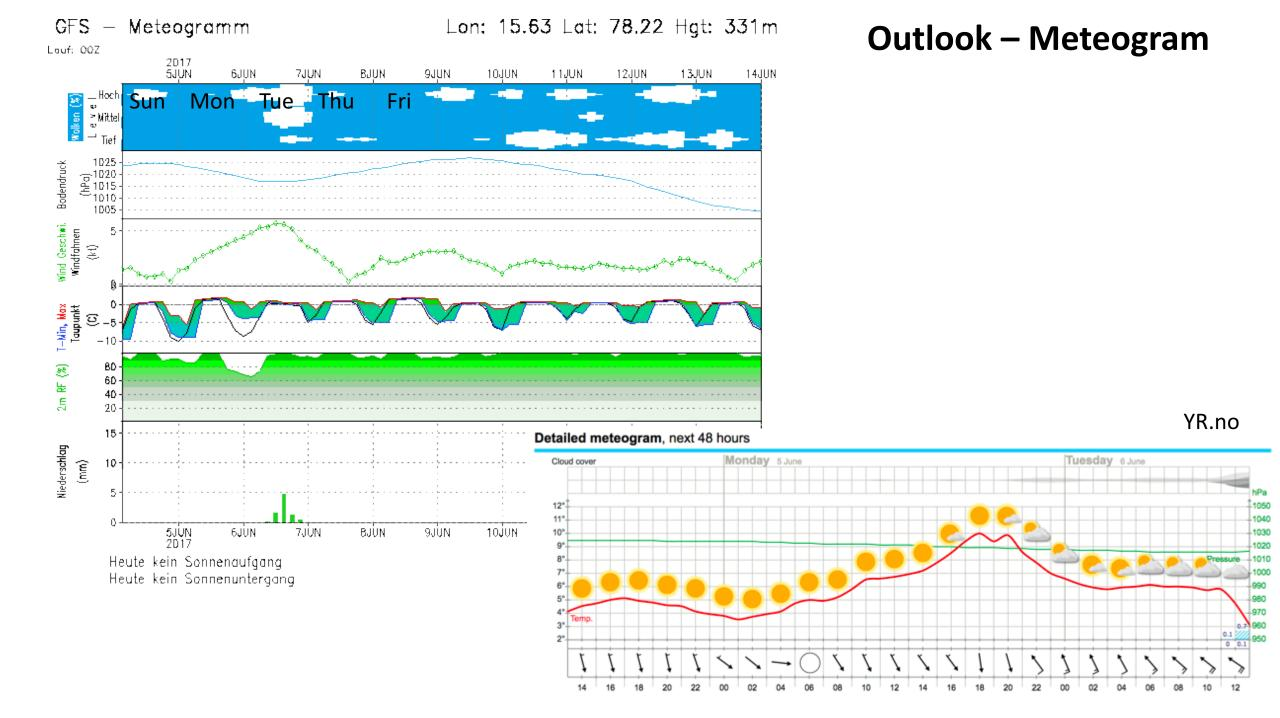


Outlook

Tue 6 June – Thu 8 June 2017

General Situation Tue 6 June 2017





GFS — Meteogramm Lauf: 00Z

Lon: 15.0 Lat: 82.0 Hgt: 0m

6JUN BJUN 9JUN 12JUN 13JUN 14JUN Sun Mon Tue Thu Fri Bodendruck (51020 至1015 1010 1005 1000 T-Nin, Max Taupunkt (C) 2m RF (%) 60 Nieders**chlag** (mm) 5JUN 2D17 12jUN 13JUN 6JÜN 7JÜN BJUN 9JUN 10jun 11JUN 14JUN


Heute kein Sonnenaufgang Heute kein Sonnenuntergang

www.wetterzentrale.de

Outlook – Meteogram Polarstern

ACLOUD

ACLOUD 2017 / Svalbard



ACLOUD Blog:

https://acloud2017.blogspot.com/

(AC)^3:

http://ac3-tr.de/