Fog in Arid regions, 23.07.2021 Fog in the Atacama and coastal clouds

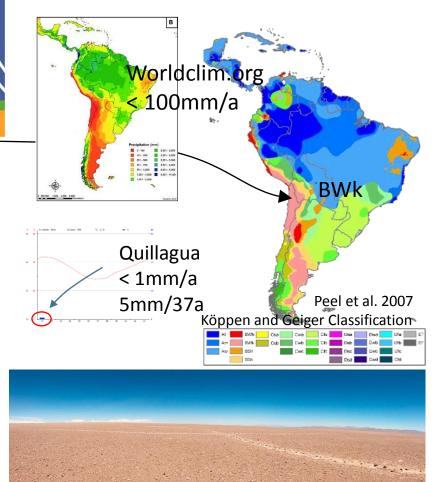


Jan Schween & Ulrich Löhnert & Christoph Böhm & Susanne Crewell Institut für Geophysik und Meteorologie, Abteilung Meteorologie, Universität zu Köln

with contributions by Sarah Westbrook, Tobias Marke (NOAA) & Ewan O'Connor (FMI) in cooperation with Juan Luis García, Pablo Osses McIntyre, Camilo del Río (PUC)

Earth - Evolution at the dry limit


- The Atacama is the driest place on earth with in some places no precipitation for years
- It has been dry for at least 10 million years. Nevertheless life has adapted to his extreme in isolated places
- Water forms the surface of earth, surface processes in absence of water are widely unknown
- There are signs of erosion by water indicating 'wet' phases
- Colaborative research center CRC-1211 'Earth evolution at the dry limit' aims to:
 - Understand surface processes (mechanisms, age, climate, ...)
 - Relate evolutionary processes to these phases







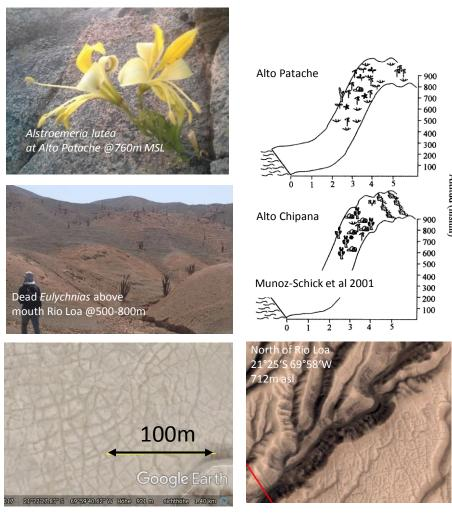
Stratocumulus from GOES16



Pacific Sc and fog

- Sc intercepts the coastal cliff and "Cordillera Costal" as fog
 - Fog oases: Lichens, Cacti, Tillandsia, ...
 - Soil: Gypsum Anhydrite conversions
 - Moisture forms landscape
- Height of Sc above ocean defines where fog occurs
- Wind and water content determine how much is available at the surface





Ground-based remote sensing station at Iquique Airport (2018/2019)

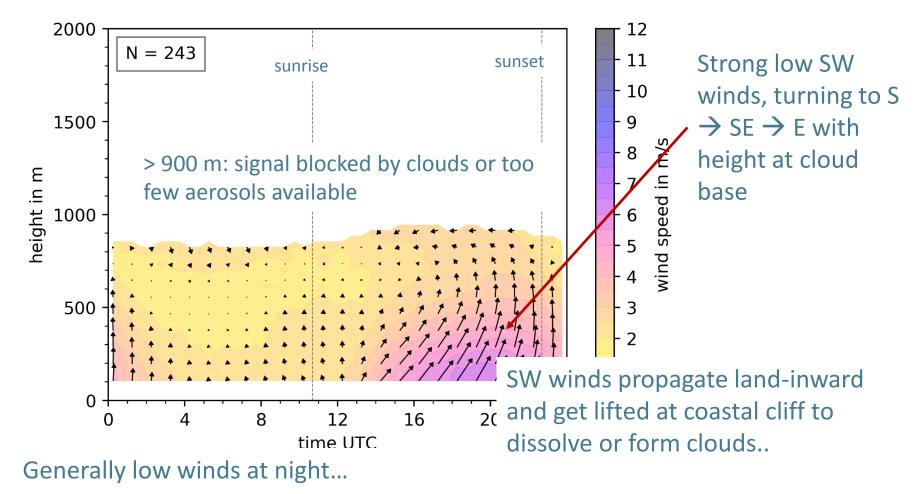
Cloud radar

Doppler lidar

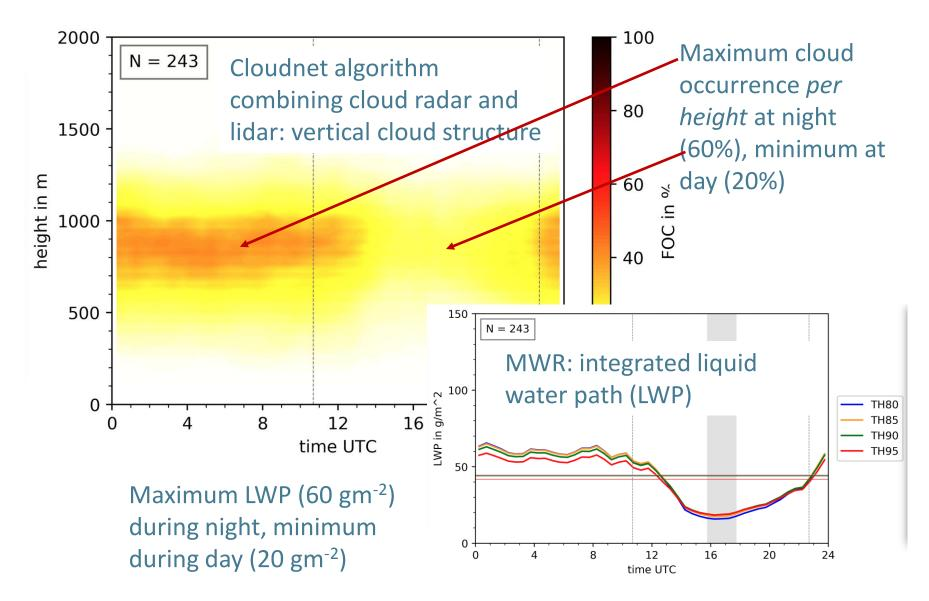
Microwave radiometer

Diurnal cycle of wind (Doppler lidar)

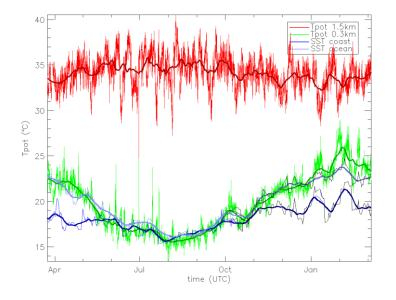
"Coastal cliff circulation"

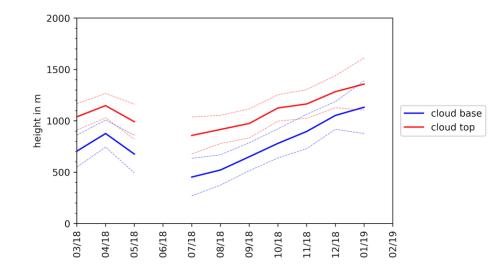


Diurnal cycle of clouds (Cloudnet)



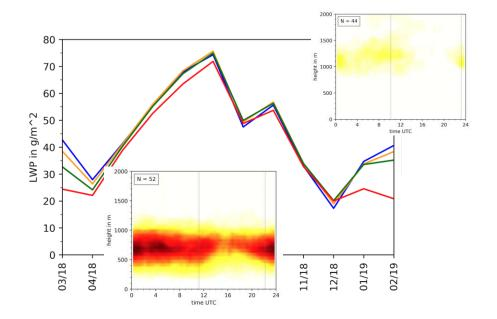
Annual cycle of Atacama coastal clouds

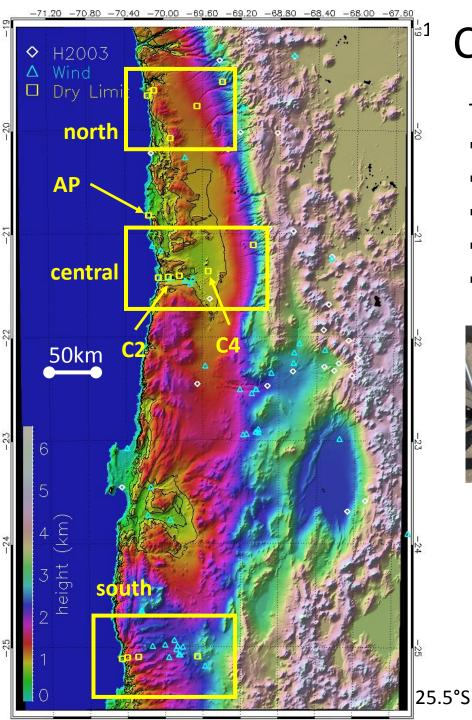




Winter: low SST, strong subsidence, low ABL → low, abundant, thick clouds, high LWP

Summer: "opposite conditions"





Climate Station network

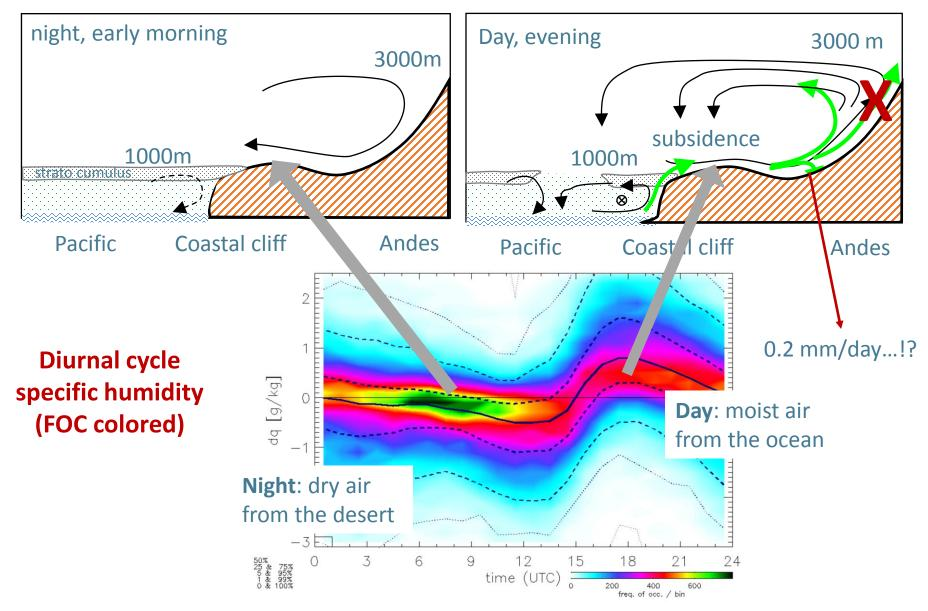
Three transsects with 5(4) stations:

- one station close to the coast
- one station at around 2300m AMSL
- stations are numbered from W to E.
- There is one ,Master' per transsect.
- Leaf wetness sensor as fog detector



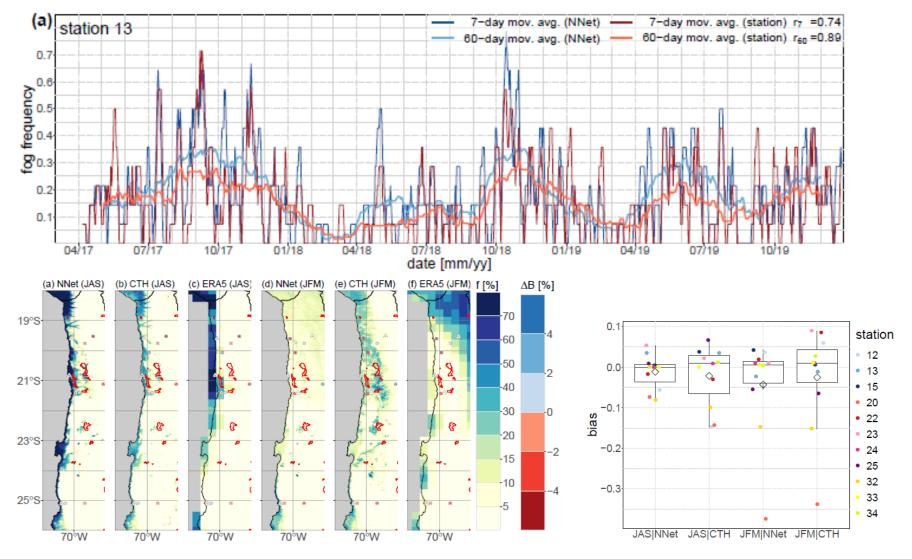


Diurnal cycle of local circulation patterns



Schween et al. 2020

Fog frequency via multi-spectral satellite data and machine learning techniques Christoph Böhm et al 2021,



Next steps...

- Add water vapor MWR observations around 2600 m MSL (Paranal)
- Perform regional high-resolution Large Eddy Simulations (LES , Δx^{250} m)
- Evaluate LES with observations

Looking for a more complete picture for the Atacama moisture supply: Where (and how...) does the water go??

Thank you for your attention!

Thanks to

Juan-Luis Garcia, Pablo Osses Mc Intyre and Camillo del Rio, who made the remote sensing deployment at IQQ possible. Clara Stock, Constanza Vargas (maintenance and technical support of the instruments at Iquique airport) **Tobias Marke (running turbulence classification scheme)** Ewan O'Connor (cloudnet processing), Anne Hirsikko and Finnish Meteorological Institute (lending windlidar) Dirección General De Aeronáutica Civil, Departamento Comercial (DGAC) (allowance to install the instruments at airport) Pavel Krobot and Rainer Haseneder-Lindt (technicians, preparation, packing and sending the instruments, setup and maintenance of the internet connection and support for the way back)